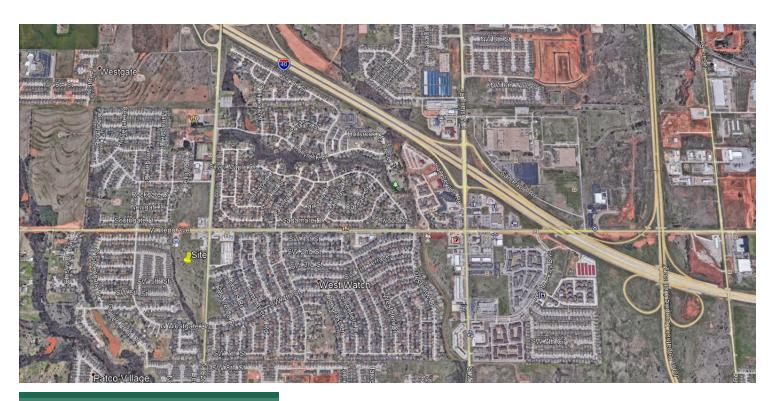


SW corner of W. Reno and Czech Hall Road Oklahoma City, OK 73099



OFFERING SUMMARY

Sale Price: \$2,750,000

Price / Acre: \$145,503

Lot Size: 18.9 Acres

Zoning: C-3 Retail

Market: Oklahoma City

Submarket: Yukon

PROPERTY OVERVIEW

Great location at the Intersection of two major suburban thoroughfares. Residential in the immediate area is steadily developing and traffic continues to increase.

LOCATION OVERVIEW

18.9 acres of land zoned C-3 located at the SW corner of W. Reno Boulevard and Czech Hall Road. Includes frontage on W. Reno and on Czech Hall Road. Neighbors include 7-Eleven and Dollar General. One mile south of I-40 Interchange with Czech Hall. All utilities to the site.

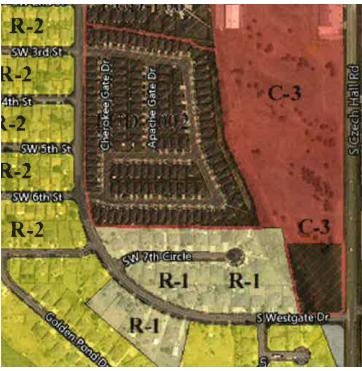
CORDELL C. BROWN, CCIM, CIPS 405.239.1222 cbrown@priceedwards.com



SW corner of W. Reno and Czech Hall Road

Oklahoma City, OK 73099





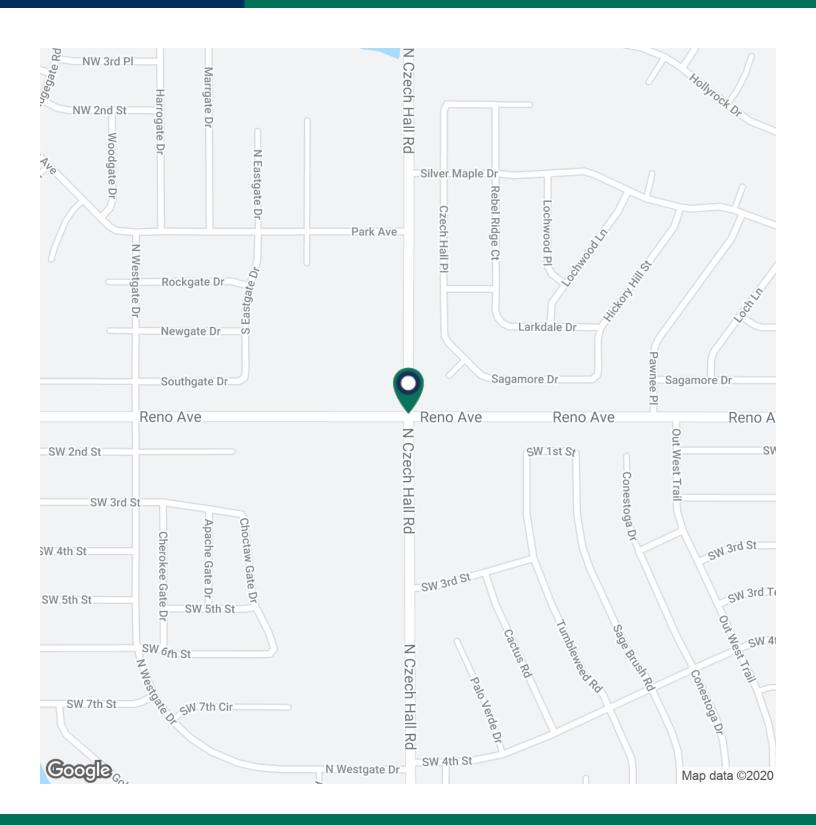


CORDELL C. BROWN, CCIM, CIPS 405.239.1222 cbrown@priceedwards.com



SW corner of W. Reno and Czech Hall Road

Oklahoma City, OK 73099

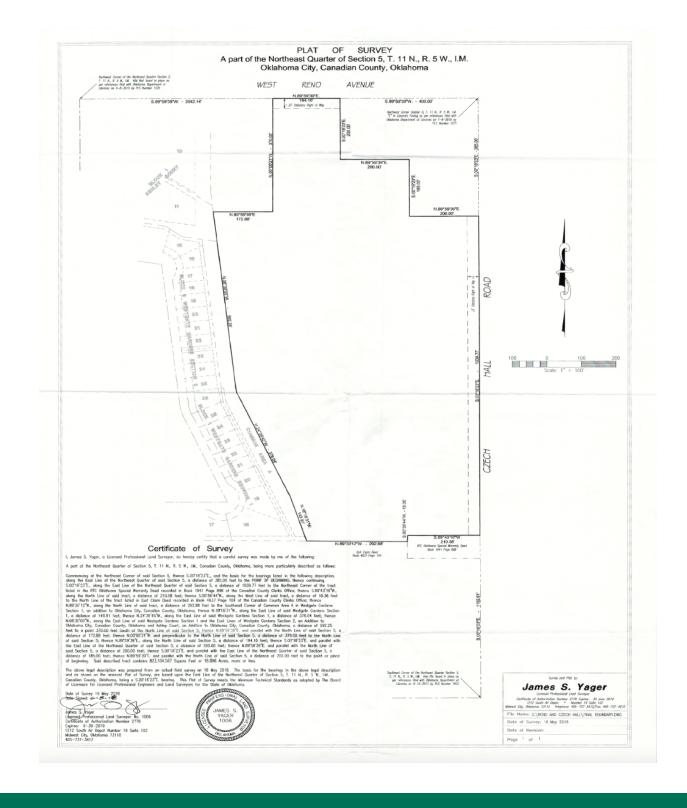




priceedwards.com

SW corner of W. Reno and Czech Hall Road

Oklahoma City, OK 73099





SW corner of W. Reno and Czech Hall Road

Oklahoma City, OK 73099



POPULATION	1 MILE	3 MILES	5 MILES
Total population	7,135	37,846	65,078
Median age	32.5	34.0	34.8
Median age (Male)	32.1	33.6	34.7
Median age (Female)	32.8	34.9	35.6
HOUSEHOLDS & INCOME	1 MILE	3 MILES	5 MILES
HOUSEHOLDS & INCOME Total households	1 MILE 2,718	3 MILES 14,373	5 MILES 24,393
Total households	2,718	14,373	24,393

^{*} Demographic data derived from 2010 US Census